Southwest Louisiana Wildflowers

When you take the road less traveled through the Creole Nature Trail All-American Road. Louisiana's Outback M. you are in for a beautiful and interesting drive. With the great variety of habitats along the trail, an extensive array of plant life exists in the area. As with most flowering plants, spring will be your most colorful season; but with our sub-tropical climate, you can expect a beautiful view the majority of the year. See the images below for identification of some of the

encounter in Southwest Louisiana.

more prominent wildflowers you are likely to

Roadsides Throughout the Area



NOTE: Plants are native to this area unless otherwise specified. Naturalized wildflowers are those introduced which now commonly occur in this area.













Spider Lily












White Topped








Beach and Chenier **Ridges in Brackish to Salt Marsh**















For more information about outdoor experiences along the Creole Nature Trail All-American Road—such as birding, fishing, crabbing and wildlife viewing-visit CreoleNatureTrail.org.

Go to iTunes App Store or Android Market and search "Creole" to download the FREE Creole Nature Trail app for your smartphone or tablet, available in multiple languages.



337.436.9588 · 800.456.7952

For complete information on Southwest Louisiana, stop by the Lake Charles/Southwest Louisiana Convention & Visitors Bureau's tourist information center located at 1205 N. Lakeshore Drive in Lake Charles or visit VisitLakeCharles.org.



Near Lake Charles, Louisiana

Prairies







ose Pink Passion I



Best Places for Viewing

- · Cameron Prairie National Wildlife Refuge's Pintail Drive
- · Sabine National Wildlife Refuge's Wetland Walkway
- · Lacassine National Wildlife Refuge pool and access areas
- · Gulf Coast Beaches
- Peveto Woods Bird & Butterfly Sanctuary
- · Roadsides throughout the area

